FLEURIEU CONNECTIONS ALLIANCE

Main South Road Duplication

MAIN SOUTH ROAD AND PEDLER ROAD (SOUTH) INTERSECTION

As part of the Main South Road Duplication project, the new Main South Road and Pedler Road (south) intersection will improve safety for local traffic.

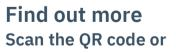
What to expect

Changes to traffic arrangements include:

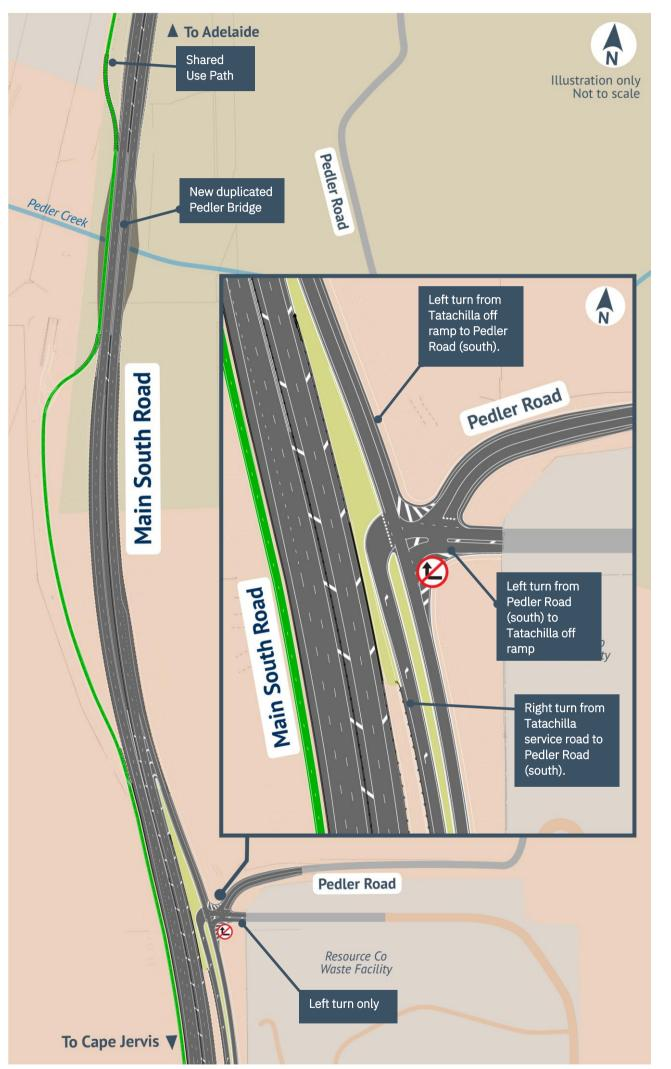
- southbound traffic on Main South Road will travel via the Tatachilla off ramp to access Pedler Road (south);
- northbound traffic will travel via the Tatachilla interchange and service road to access Pedler Road (south);
- traffic exiting Pedler Road (south) can only turn left onto the Tatachilla off ramp, and will use the Tatachilla interchange to travel in the desired direction.

U-turns:

- U-turn functions are available for traffic in both directions at the signalised intersections on Tatachilla Road and Port Road;
- for southbound traffic, a U-turn facility is located between Branson Road and Malpas Road; and
- for northbound traffic, a U-turn facility is located between Thomas Road and Sherriff Road.








contact the FCA team using the details below:







Australian Government



Government of South Australia